ACTIVE AND CLEAN CONNECTIVITY

BUSINESS CASE

EXECUTIVE SUMMARY

This is a Business Case for the Active and Clean Connectivity programme which forms part of the Vision King's Lynn Town Deal programme. This project brings together a package of measures to support active & clean connectivity including:

- Priority schemes identified in the Local Cycling & Walking Infrastructure Plan (LCWIP),
- Nar Ouse Enterprise Zone Active Travel Hub;
- Baker Lane Active Travel Hub; and
- Travel Plan Fund.

The programme will be delivered in partnership with Norfolk County Council as the highway's authority and lead partner in the delivery of the King's Lynn Transport Strategy.

The Business case sets out the strategic, economic, commercial, financial and management aspects of the project to ensure a robust and deliverable project to unlock the Town Deal funding. The Business Case has been developed through extensive market research, consultation, engagement and advice from industry best practice. The Value for Money assessment undertaken in accordance with HM Treasury Green Book guidance estimates a benefit cost ratio of 3.44.

The Business Case is a requirement of the government's Towns Fund programme to confirm the funding offered under the Heads of Terms agreed in June 2021. This business case will follow the King's Lynn Town Deal Board's Local Assurance Process prior to submission of a Business Case Summary Document to government.

INTRODUCTION

King's Lynn is the major commercial, retail and service centre for a large area of East Anglia, and the largest town in West Norfolk. The town itself has a population of 49,000 and its wider rural catchment area spans 500 square miles of the Fens, Norfolk, south Lincolnshire and Cambridgeshire and a population of approximately 250,000 people, including the smaller towns of Wisbech, Swaffham, Hunstanton and Downham Market.

King's Lynn is well-connected by rail to Ely and Cambridge, with a direct hourly service to London. The A47, A10 and A17 are important routes for logistics in the town, and connect to Norwich in the east in an hour and west to Peterborough and the Midlands.



The Town Investment Plan has set clear priorities and a vision for King's Lynn that delivers:

- A repurposed town centre with new experiences and enterprise
- A high-quality residential and leisure offer in the historic town core and riverfront
- Growing innovative businesses
- New opportunities for skills and jobs for young people
- A sustainably connected town.

Active and Clean Connectivity is one of several Towns Fund projects that will help to deliver this vision, promoting active travel as a safe and attractive modal option, reducing congestion and improving air quality. The project will deliver a package of measures including:

- Priority schemes identified in the Local Cycling & Walking Infrastructure Plan (LCWIP),
- Nar Ouse Enterprise Zone Active Travel Hub;
- Baker Lane Active Travel Hub: and
- Travel Plan Fund.

The proposed scope of the ACC programme has evolved since the outset of the Town Deal process. A reprioritization exercise was undertaken in April 2022 which sought to realign the programme with agreed budgets and remove high risk schemes which could compromise the success of the overall programme whilst maximizing the likely success of remaining projects. For ACC this led to the removal of the following projects:

- Gyratory; and
- Sandline Bridge.

The Gyratory has now formed part of Norfolk County Council's £24m bid to the governments Levelling Up Fund (LUF) alongside the Southgates project. The scheme will cost almost £27m and include a land value contribution from the Borough Council and a cash contribution from the County Council. The scheme will be delivered in partnership with the Borough Council and facilitate a bold transformational masterplan to regenerate the area around the historic 15 century Southgate. A decision on the outcome of this LUF bid is expected in late 2022.

Alternate funding will be sought to enable the delivery of the Sandline Bridge.

Development costs have been incurred to date for the Gyratory and Sandline Bridge, initially funded by Town Deal accelerated funding. As such, costs to date for both schemes will be set out within the Financial Case of this Business Case.

The Borough Council of King's Lynn & West Norfolk is the accountable body. However, the programme will be delivered in partnership with Norfolk County Council as the highway's authority and lead partner in the delivery of the King's Lynn Transport Strategy.

This business case sets out the Strategic, Economic, Financial, Commercial and Management case for the project. In addition to the five cases the appendix includes:

- Detailed Cost Breakdown by Project
- Risk Register
- Stakeholder Mapping
- Monitoring and Evaluation Plan.

STRATEGIC CASE

STRATEGIC CASE

INTRODUCTION

This Strategic case sets out the rationale, background, policy context and strategic fit of the public expenditure, and includes clear objectives with a robust logic of change from inputs to outcomes.

Active and Clean Connectivity (ACC) is one of several projects being taken forward by the King's Lynn Town Deal Board under the government's Towns Fund programme. The project will deliver a package of measures including:

- Priority schemes identified in the Local Cycling & Walking Infrastructure Plan (LCWIP),
- Nar Ouse Enterprise Zone Active Travel Hub;
- Baker Lane Active Travel Hub; and
- Travel Plan Fund.

The project seeks to

- Improve affordability, convenience, reliability, and sustainability of travel options to and from places of work;
- Improve affordability, convenience, reliability, and sustainability of travel options to and from places of interest (especially shops and amenities); and
- Reduce congestion within the town.

All elements of this project respond directly to known local transport and air quality issues. The project will help to address the air pollution and congestion around the town centre, with the area being designated an Air Quality Management Area. The project seeks to deliver on the declaration of a climate emergency by the Borough of King's Lynn and West Norfolk (BCKLWN) by encouraging the use of active and clean forms of transport and removing some of the perceived barriers which are currently in place.

The project will encourage local people to choose active and clean travel, helping the environment, supporting health and wellbeing, and helping to free up the road network for those who need to travel by car. This project acknowledges the rural nature of west Norfolk and focuses on improving the walking and cycling network for those who can choose to travel on foot or by bike within the King's Lynn urban area, and promoting greater use of public transport. Active and Clean Connectivity will complement and create connections with all the other Town Deal projects, improving accessibility for all, particularly for disabled, pushchairs and mobility scooter users.

The Borough Council of King's Lynn & West Norfolk is the accountable body for the Active and Clean Connectivity project. However, the programme will be delivered in partnership with Norfolk County Council as the highway's authority and lead partner in the delivery of the King's Lynn Transport Strategy.

CASE FOR CHANGE

An in-depth review of the evidence base underpinning the Strategic Case has been undertaken to inform a holistic understanding of the issues and opportunities in the study area that investment may alleviate.

A summary of the issues and opportunities is presented below.

Connectivity and Growth

King's Lynn is well connected by rail and the A10 to Cambridge and London and by the A47 to Norwich, Peterborough and the Midlands and North. A large area of over 500sq miles is served, with many smaller towns and villages, including the tourist hotspots of the North Norfolk coast and Hunstanton as well as large areas of the Fens. The wider economy of the East of England has grown fast in recent years and is a major engine of UK growth, linked to the Cambridge, Oxford, Milton Keynes Arc. The relative affordability, high quality of life and good rail and road connectivity is a real opportunity for the area to contribute and benefit from this wide regional growth – King's Lynn is an attractive location for business investment and within reach for people looking for longer but less frequent commutes.

Developing well connected and sustainable active travel infrastructure is imperative for the future economic and business growth of King's Lynn. *Table 1* demonstrates that the birth of new enterprises in the town has remained steady between the period 2015-2019. The decrease in 2020 is likely to have been abetted by the Covid-19 lockdown. Evidence suggests there is a continuously high 1-year survival rate of these enterprises, promoting King's Lynn as an attractive location to start a new business¹.

Table 1: Table showing the number of new enterprises from 2015-2020 and their 1-year survival rate (ONS, 2020)

King's Lynn and West Norfolk Business Demography	2015	2016	2017	2018	2019	2020
Number of enterprise	530	540	485	525	520	490
births						
1-year survival rate of	500	495	455	485	455	n.a.
the enterprises	(94.3%)	(91.7%)	(93.8%)	(92.4%)	(87.5%)	

The proposed Active Travel plans, and new and improved active travel will continue to support King's Lynn's development into a hub for economic growth and business drive, where employees will be able to travel to work sustainably through active travel opportunities. In turn, this could attract new employees and enterprises to King's Lynn and support the growth of the town to create a greener, better connected and more prosperous town.

The opportunity for new homes in both historic buildings and new build in the town centre will provide accessible town centre living in a unique historic environment close to the station. Currently, there is limited connectivity between different modes of transport in King's Lynn, particularly between cycling, bus, and rail. The proposed LCWIP scheme responds to this issue and supports improved connectivity between modes, particularly with new crossing developments on Tennyson Avenue, removing cyclist dismount signs and including raised tables over the junction to the train station.

Bringing people into the town cleanly and safely

A high proportion of Kings Lynn's residents rely on the car as their primary mode of travel². Rail usage has increased, with further improvements planned, but bus service levels are low, and business and resident perception is that local villages close to town are poorly served by public transport.

Longer journeys are likely to incur multiple fares from more than one travel operator and bus fare levels are not competitive with town centre car parking charges. Active travel infrastructure is currently fragmented and in parts inadequate to accommodate continuous walking and cycling routes along key corridors. As a result, there is little incentive for users to adopt alternate modes of travel to car. Additionally, there is a notable lack of secure storage for bicycles which could further discourage active

7

¹ Office of National Statistics, Business Demography 2020

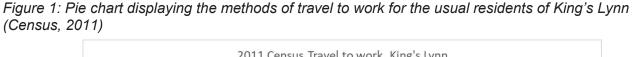
² 2011 Census Data

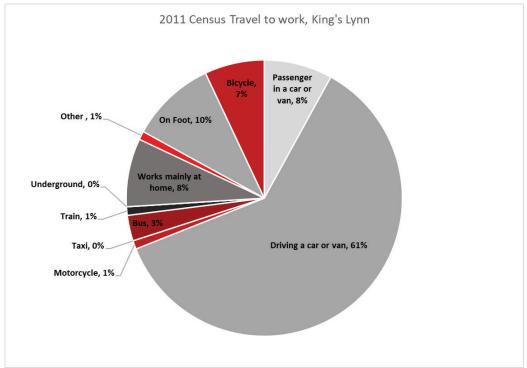
travel. The outputs of two new active travel hubs in King's Lynn, where secure cycling storage would be provided responds appropriate to this issue.

There are numerous car parking spaces, particularly in the town centre, which often don't reach their capacity with a demand of 2,306 out of 2,560 parking spaces at the busiest time of the year. It is evident that cars continue to park on roads and footways, creating dangerous environments for cyclists and pedestrians. Safety is a key issue for cyclists and pedestrians in King's Lynn, with 35% of the collisions in 2013-2017 involving a cyclist or pedestrian³.

The King's Lynn Walking and Cycling audit (2018), recognised the key areas in King's Lynn that were deemed unsafe or had absence of wayfinding for active travel. Hardwick Road Roundabout, one of the main routes into the town centre from the wider area, is heavily congested with no wayfinding signs. The proposed LCWIP scheme will respond to this issue by widening cycle lanes and improving wayfinding, encouraging people to choose active travel from wider areas, and creating a safer and more attractive environment for pedestrians and cyclists.

Car use in King's Lynn is high, with clear pinch points for congestion, including; the A149 in the town centre, Gaywood Clock area and around the Southgate roundabout. Driving is the most common primary mode of transport to work, accounting for 69% of journeys. *Figure 1* evidences that driving to work specifically by car or van accounts for 61% of all travel modes which is 7% higher than the national average. Cycling and walking is high with 17% of journeys to work compared with 8% for England. There is therefore a base of active travel journeys in the town on which to build, which could be supported by improved active travel infrastructure, encouraging more people to walk or cycle to work rather than drive.⁴





Distances travelled to work in King's Lynn are predominantly short, with 65% of all journeys being less than 15km in length and 34% are less than 10km in length. Having a high number of short journeys makes active travel a viable option for many, providing the town is served by safe and well-connected

-

³ King's Lynn Transport Study & Strategy 2018

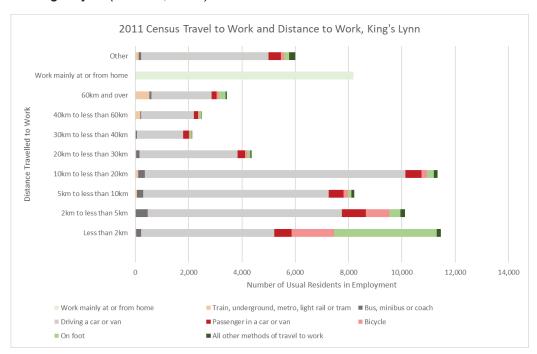
⁴ 2011 Census Data

infrastructure. Of all people driving to work, 58% travel less than 15km and 23% travel less than 10km. There is a clear opportunity to encourage individuals to switch to modes of active travel for work purposes⁵.

Out of the usual residents who travel under 2km to work, 47% cycle or walk, as displayed in Figure 2⁶. The proposed LCWIP schemes could support increased uptake of active travel not only for the residents who travel short distances, but also to encourage those who travel further from the close-by villages. King's Lynn is well placed to promote increased uptake of active travel, supported by improved infrastructure through the delivery of the ACC project.

The greater the distance of travel the lower the cycle mode share is, indicating that routes outside the town centre are poor and inaccessible. The proposed LCWIP schemes and active travel hubs will deliver better active travel infrastructure beyond the town centre, encouraging people to cycle and walk further distances to work or leisure, by providing easier and accessible infrastructure.

Figure 2: Graph displaying methods of travel to work and distance travelled for usual residents in employment in King's Lynn (Census, 2011)



Over time, the residents of King's Lynn's attitude towards active travel has improved, with an increase in the amount of people walking and cycling for any purpose from 2015 to 2020, presented in Table 2. Despite this improvement, the statistics are still lower than the English average. Improved opportunity to adopt active modes of travel through improved infrastructure and enhanced connectivity could support increased uptake.

⁵ King's Lynn Transport Study & Strategy 2018

⁶ 2011 Census Data

Table 2: Table displaying the percentage of people cycling and walking in King's Lynn between 2015-2016 and 2019-2020 and their frequency (Department for Transport, 2021)

	2015-2016				2019	9-2020		
	Once per month (%)	Once per week (%)	Three times per week (%)	Five times per week (%)	Once per month (%)	Once per week (%)	Three times per week (%)	Five times per week (%)
King's Lynn & West Norfolk	78	67.8	41.7	30.9	75.9	68.5	46.4	31.6
England	79	70.5	45.7	34.2	76.4	69.3	46	34.5

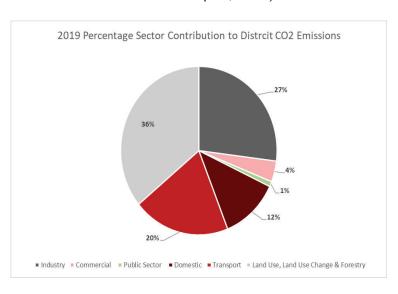
Creating a cleaner and greener town for all

BCKLWN declared a climate emergency in the summer of 2021, committing to net zero targets by 2035. *Figure 3* indicates that the transport sector, represented as road transport, is the third highest emitter of CO2 in King's Lynn and West Norfolk. Air pollution levels from traffic emission are worse from some of the major roads such as the A148 Wotton Road, Nar Ouse Way, Edward Benefer way and A149 Hardwick Road.

Providing better sustainable travel options in King's Lynn will help support the councils' targets of net zero, and moreover support the decrease of emissions for one of the biggest emitting sectors in the borough⁷.

The levels of NO2 and other air pollution in King's Lynn have been decreasing since the AQMA was introduced, with NO2 annual mean concentrations within 10% of the annual mean target for NO2

Figure 3: Pie chart displaying the 2019 CO2 emissions per sector in King's Lynn and West Norfolk (BCKLWN emissions report, 2019)



during 2020. However, this is likely to have been aided by the reduction in road traffic during the Covid-19 pandemic. The ACC programme could support this continued decrease in air pollution levels which will in turn help create positive impacts on residents' health and wellbeing.

Congestion areas are worst during weekday rush hours, and on weekends when routes to access nearby coastline, leisure and tourism attractions are an issue. Specific roads where congestion is prominent include Hardwick Road and Gayton road roundabouts, Low Road, Wootton Road and Edward Benefer Way. This raises air quality concerns, limits growth opportunities for residential areas and access to town services and limits the attraction for people travelling into the town centre.

Developing the LCWIP active travel schemes, such as routes into Woottons, North Lynn, Gaywood and Fairstead will help support and encourage people to choose active travel options, instead of driving. This will help support a decrease in congestion in these areas identified, to create a safer, healthier and more sustainable transport network. The delivery of a new toucan crossing on Low Road and Gayton Road will protect the safety of pedestrian and cyclists crossing a busy congested road.

⁷ King's Lynn and West Norfolk District CO2 emissions report 2018 to 2019

In addition, the development of the new active travel hub in Nar Ouse, will help support the heavily congested hotspot on Nar Ouse Way with congestion extending 170m from the roundabout at morning peak times. A new active travel hub here will help encourage more people to cycle and walk and use public transport from outside of the town centre. The potential worsening of congestion in King's Lynn in the future could provide barriers for economic and sustainable growth.

Figure 4 displays the delay in seconds per mile on strategic roads and local A roads in King's Lynn. There is more congestion and delay in the town centre, compared to the local A roads which travel outwards, away from the centre. The A47 running south to King's Lynn is heavily congested with high delay times. The increase of active travel infrastructure in and out of the town centre could encourage more people to choose active travel when travelling to work, thus decreasing the amount of delay and congestion, particularly at peak times. Not only will this support the council's climate change goals, but also create a safer, healthier environment for the residents of King's Lynn.⁸

Figure 4: Maps displaying the Major (right) and A roads (left) in King's Lynn and their average delay, seconds per vehicle per mile (Department for Transport, 2021)



11

⁸ Department for Transport, SRN Speed and Delay 2021

POLICY ALIGNMENT

This project aligns closely with a number of national, regional and strategies and priorities:

National:

- **HM Government Build Back Better High Streets (2021)** Investment in green infrastructure is one of the 5 priorities set out in the vision by government to support places to achieve its local objectives. Town Deals are integral to helping the government level up and support delivery against the priorities it sets out at a local level. This project also complements recent work undertaken as part of the Reopening the High Streets Safely Fund ERDF programme.
- Levelling Up the United Kingdom the government white paper sets out ambitions to improve
 connectivity. The Government has also made it their ambition to reduce disparities in Healthy Life
 Expectancy (HLE). Provision of new and improved active travel infrastructure will encourage uptake
 of more active modes of travel supporting improved health and wellbeing for users, aligned with the
 Governments ambitions.
- Streets for All (2008) advice for Highway and Public Realm Works in Historic Places by Historic England. The project has been designed with consideration to the five goals set out in the guidance and aims to improve the route across all goals as far as possible within the budget available.
- Department for Transport, Transport Investment Strategy seeks to 'create a more reliable, less congested, and better-connected transport network that works for users who rely on it'. ACC is well aligned with the strategy and will make it irresistibly easy for people to choose healthier, environmentally friendly, and cost-effective ways to travel in and around King's Lynn town centre and urban areas. The project will also encourage local people to choose active and clean travel, helping the environment, supporting health and wellbeing, and helping to free up the road network for those who need to travel by car, reducing overall congestion.
- Department for Transport, The Second Cycling and Walking Investment Strategy outlines the
 total investment into active travel across Government through to 2025. The Strategy sets out
 ambitions to increase the percentage of short journeys in towns and cities that are walked and
 cycled and delivery a world class cycling and walking network. The ACC programme will support the
 Governments ambitions and support the delivery of a holistic active travel network across Kings
 Lynn and West Norfolk, encouraging uptake of cycling and walking.
- Department for Transport, Decarbonising Transport Plan seeks to make cycling and walking the
 natural choice for all who can take it. ACC is well aligned with this plan as it will improve the safety,
 quality and connectivity of the active travel network making cycling and walking a viable and
 attractive option for travel.
- **Department for Transport, Gear Change** seeks to transform the role cycling and walking can play in our transport system. The strategy outlines an ambition to create healthier, happier and greener communities through increasing the number of people walking and cycling and reducing the number of short journeys which are made by car. Delivery of the ACC project is well aligned with the Government ambitions set out in the Gear Change strategy.

Regional:

• The **Norfolk and Suffolk Economic Strategy** identifies King's Lynn as a priority place for growth. Sustainable transport infrastructure solutions must evolve alongside economic growth. ACC will provide users with an improved sustainable infrastructure solution which supports connectivity across the borough.

Local:

• King's Lynn Towns Investment Plan (2021) sets out the vision and priorities for investment through the Towns Fund. This includes 'A sustainably connected town - through reduced congestion and better connectivity between the town, its catchment area and residential growth areas, creating

safer walking and cycling routes and supporting remote working' The project directly aligns and aims to deliver against these aims through the proposed interventions.

- Borough Council of King's Lynn & West Norfolk Local Plan Review (2021-2036) seeks to
 improve accessibility for all and enhance connectivity to services including; education, employment,
 health, leisure and housing. Delivery of the ACC project will enhance accessibility and connectivity
 whilst also encouraging local people to choose active and clean travel, helping the environment,
 supporting health and wellbeing, and helping to free up the road network for those who need to
 travel by car.
- West Norfolk Climate Change Strategy (2021-24); the project will contribute to the actions identified. Including contributing to the delivery of over 100 miles of safe and direct cycling and walking network and the delivery of Electric Vehicle Charging Points.
- King's Lynn Spatial Strategy designed to improve connectivity between new and existing residential areas, employment centers, education and healthcare provision and the town centre, improving gateways and enabling safer, more active travel. The strategy aims to both bring more people into the town centre, open up new growth sites, improve digital connectivity and take up and make it easier for everyone to travel around the town as a whole, whilst reducing carbon emissions, improving air quality and further increasing active travel.
- **Kings Lynn Town Centre Parking Strategy** recognises the important role that 'Park and Ride' type sites can play to effectively increase parking provision in the town centre, by providing attractive alternative parking options, and reducing the need for car trips to be made into the town centre.
- Local Cycling and Walking Infrastructure Plan has been developed by BCKLWN working with NCC. The plan identifies and prioritises cycling and walking network improvements that can be implemented in the short, medium and long term. The plan seeks to improve the connectivity and accessibility of Kings Lynn's cycling and walking network for everyone. Recommended improvements also aim to encourage active travel such as walking and cycling in place of car journeys which will bring health, environmental and economic benefits to the region. The ACC project will deliver a number of high priority interventions recommended in the LCWIP. The LCWIP also identifies the proposed ATH to provide cycle parking, cycling facilities and associated infrastructure on the outskirts of the town to serve the Nar Ouse Business Park and provide inward town travel.
- **BCKLWN Corporate Business Plan** seeks to protect, promote and enhance the borough's natural and built environment. Reduced congestion in the town centre through the delivery of viable and attractive modal alternatives will improve the environment.
- **King's Lynn Transport Strategy** seeks to realise a number of objectives as set out below. ACC is well aligned with the strategy and will support the delivery of a number of identified objectives.
 - o Provide a safe environment for travel by all modes
 - Encourage town centre accessibility by all modes, whilst conserving and enhancing Kings Lynn's rich historic environment
 - Support sustainable housing and economic growth
 - o Reduce the need to travel by car through development planning
 - Manage traffic congestion in King's Lynn
 - Increase active travel mode share for short journeys
 - o Promote and encourage the use of public transport
 - o Reduce harmful emissions and air quality impacts

VISION AND OBJECTIVES

Vision

A sustainably connected town - through reduced congestion and better connectivity between the town, its catchment area and residential growth areas, creating safer walking and cycling routes and supporting remote working.

Aims

- Improved active travel links;
- Reduced congestion and better connectivity between the town, its catchment area and residential growth area; and
- Improved health and wellbeing outcomes

Objectives

- Reduce congestion within the town
- Better connectivity across the town
- Install active travel infrastructure
- Support improved accessibility between employment areas and the town centre/residential areas
- Improved pedestrian and cyclist routes
- Reduce pressure on town centre parking through out of town parking provision
- Support green infrastructure
- Support growth and attractiveness of employment areas.

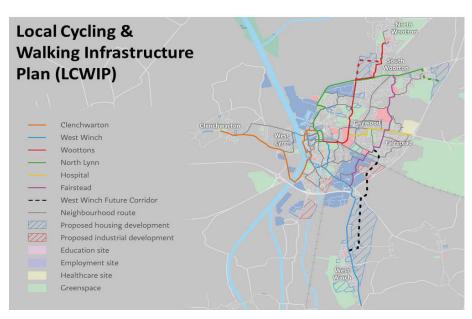
The proposed ACC programme will support the BCKLWN corporate objectives as described in the table below.

Outcome	Relationship to Corporate Priorities	Measurement Criteria		
Improving active travel within King's Lynn and West Norfolk.	Three - Protecting and enhancing the environment including tackling climate change:	Baseline data and outcome data (number of active travel journeys before and after delivery). Increased usage of		
	Develop and implement the council's carbon reduction strategy and encourage our partners, communities, and local businesses to reduce their environmental impact.	the cycle routes and therefore less journeys being undertaken by cars, will help to reduce congestion, our community's environmental impact, encourage sustainable living, help protect the Borough's environment, and help promote healthy and active		
	Three - Protecting and enhancing the environment including tackling climate change:	lifestyles.		
	Encourage sustainable living through our local plan and development policies.			
	Five - Creating and maintaining good quality places that make a positive difference to people's lives:			
	Protect, promote, and enhance the borough's natural and built environment.			
	Six - Helping to improve the health and wellbeing of our communities:			
	Support our local communities to be healthy and more active			

THE PROPOSED INVESTMENT

LCWIP Routes

Working in partnership, Norfolk County Council (NCC) and the Borough Council of King's Lynn and West Norfolk (BCKLWN) have carried out extensive study work and devised a transport strategy for King's Lynn which has been adopted by both councils. To develop this strategy further they created a Local Cycling and Walking Infrastructure Plan (LCWIP) for King's Lynn and neighbouring civil parishes. The purpose of the plan is to identify and prioritise cycling and walking network improvements, informed by quantitative data sources, spatial



analysis, site surveys and consultation undertaken in 20209.

The ACC programme, proposes the delivery of the following interventions to support the creation of the active travel network identified in the LCWIP:

- Reffley Road
- Fairstead Cycleway
- Oldmeadow Road
- Fairstead Improvements
- Bishops Road to Gaywood Hill Drive
- Gayton Road toucan crossing
- Low Road/Hall Lane toucan crossing
- Tennyson Avenue railway crossing
- Low Road/Wootton Road toucan crossing
- Edward Benefer Way cycle lane connect to St Edmundsbury Road
- Edward Benefer Way junction with Bergen Way
- Edward Benefer Way toucan crossing
- Hardwick Roundabout
- St Valery Lane cycle chicane barriers review

Investment in LCWIP interventions as set out above will support realisation of the following benefits:

- Increased uptake of cycling and walking;
- Improved connectivity;
- Improved air quality;
- Reduced congestion;
- Combatting climate change;
- Improved physical and mental health; and
- Addressing inequalities, including for individuals most disproportionately impacted by the current cost of living crisis

⁹ Walking-and-Cycling-Survey-Executive-Summary.pdf (visionkingslynn.co.uk)

Nar Ouse Active Travel Hub

The Nar Ouse Enterprise Zone has seen strong demand for businesses wanting to be based in this accessible and prominent part of the town with new, high-quality premises. The King's Lynn Innovation Centre (KLIC) has many businesses that have outgrown the original space¹⁰, but want to stay in the town and be close to collaboration and networking opportunities.

The Nar Ouse Active Travel Hub is a multi-modal transport interchange within the Enterprise Zone. The project includes; pay and display parking for a maximum of 50 spaces, provision for 6 electric vehicle charging, cycling infrastructure to include



secure storage, electric cycle charging, lockers and associated facilities, secure future planned infrastructure for the potential future development of the Innovation & Collaboration Incubator on the adjacent site and bus laybys on Nar Ouse Way to provide a multi modal point for bus services. The project is split into phases to suit growing demands and funding availability. Towns= Deal funding is being sought to enable the delivery of Phase 1 only.

Scheme delivery will provide the necessary infrastructure to support ongoing development of the Enterprise Zone and overflow car parking for the KLIC. The scheme will also provide an out of town location, adjacent to the A47, to encourage walking and cycling to the town centre on the neighbourhood cycle route network and an out of town car parking on a key bus route (Excel X1) to the town centre as part of a wider town parking strategy.

Short term benefits of the proposed ATH could include:

- Increased parking resilience for the KLIC and the Nar Ouse Enterprise Zone, for occasions when
 parking demand is higher than usual benefitting people working at KLIC or within the Nar Ouse
 Enterprise Zone directly and reduces the risk of inappropriate or unsafe parking on the public
 highway.
- Reduced pressure on town centre parking through encouraging a proportion of people travelling into the town centre to do so by sustainable modes for the last mile benefitting those who wish to access the town centre, particularly those who do need to drive into the town centre for one reason or another, and benefitting the businesses in the area.
- Increased resilience in the local highway network, which could reduce congestion in the town centre through reducing reliance on the private car – benefitting anyone travelling at peak times in King's Lynn.
- Improved connectivity with public transport services benefitting those who may wish to travel by bus and improving the overall resilience and capacity of the wider transport network.
- Improved access to the town centre active travel routes for those who live outside of the urban area, through providing edge of town parking which links to these routes benefitting those individuals and further reducing congestion in the town centre.

Longer term benefits of the ATH could include:

- Improved air quality through increased adoption of sustainable modes of travel and use of electric vehicles benefitting everyone but especially children and vulnerable people.
- Reduced carbon footprint of journeys made in King's Lynn through an increased proportion of trips being made by sustainable modes and electric vehicles.
- Improved public health through increased active travel.

¹⁰ Feedback from Town Board Business Workshops

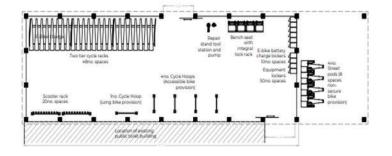
 Futureproofed to accommodate bike and scooter hire to create a network with other hubs e.g. Baker Lane ATH.



Baker Lane Travel Hub

A small-scale Active Travel Hub on the Baker Lane Carpark within the town centre to begin a network of secure cycle storage facilities. The proposed facility will include;

- Secure Cycle Storage;
- Electric cycle charging;
- · Lockers and associated facilities; and
- Connection to the existing public toilet facilities.



The Travel Hub development is part of the Community Renewal Funded feasibility for a network of travel hubs across King's Lynn to support multi modal trips increasing the opportunities for clean transport. The pilot and engagement at Baker Lane will support the design and development of future travel hubs across King's Lynn.

The overall benefits will provide additional multi modal travel options, reducing the reliance on private car use with additional benefits of improved travel hub delivery in the future with the engagement providing the baseline and business cases for new Travel Hubs.

Travel Plans

BCKLWN will support six businesses to prepare an Active Travel Plan. The preparation of the Travel Plan will inform the creation of an accurate understanding of how staff are currently travelling to and from work and scope what active and sustainable modes are available on an individual basis. The completed Travel Plans will:

- Identify simple steps employers can take to enable their staff to travel more sustainably (promote C2W scheme, public transport discounts, lockers, showers, cycle parking etc).
- Provide a platform for:
 - Conversations with employers about the importance and benefits of staff health and wellbeing and the role physical activity plays
 - Conversations with Public Transport providers to highlight key routes that staff could benefit from
- Highlight locations that would be prime for eBike/Scooter sharing/active travel hubs.
- Inform local infrastructure improvements that would have a positive impact on sustainable travel modes.

To date, the following organisations have pledged their commitment to participate in the creation of a bespoke Travel Plan. These include:

- Greenyard Frozen Foods;
- Mars; and
- NHS.

Further engagement will be undertaken to secure participation from a further three organisations.

The full cost of the Active and Clean Connectivity project is estimated to be £6,255,626 of which £4,232,876 will be provided by the Towns Fund, £2,022,750 will be sourced from Business Rates Pool (BRP).

Project Risks, Constraints and Interdependencies of the proposed investment

The Project Board have considered the risks, constraints and interdependencies of the project and the mitigations they can take are included in the Risk Register shown in Appendix 2. A summary of the main risks are as follows:

Risk	Mitigation
Material price increases.	Budgetary figures inclusive of risk allowance and inflationary figures. Once approved, Early Contractor Involvement to secure costings.
Staff resources to develop schemes as required.	Appoint suitably qualified consultants to support internal resource. Consider recruitment of additional staff if required.
Programme delay results in insufficient spend against agreed targets	Programme has been developed with sufficient contingency to prevent delays resulting in delayed spend. Project elements which were perceived to be of greatest risk to programme were removed during the project development phase. Eg. Gyratory.
Staff resources to deliver schemes as required.	Appoint suitably qualified contractors to support internal resource. Consider recruitment of additional staff if required.
Inappropriate procurement route chosen to deliver the project, results in adverse impact on schedule or cost.	Procurement route for each stage discussed and assessed with Project Delivery team to ensure right procurement route is mutually agreed.
Stakeholders not consulted or engaged sufficiently during scheme development leading to adverse impact and lack or buy in.	Public relations and Communications Plan developed to ensure the public and stakeholder are informed and the correct information is being published.

The key interdependencies of the project are:

 Match funding support is required from Business Rates Pool to complete the funding package. In a sense this is the most important critical success factor for without full matched funding the project could be delayed whilst alternative funding is investigated in an environment where construction costs are escalating virtually weekly.

- Obtaining planning permission for the Active Travel Hubs. Preliminary discussions have been had in this regard with officers to achieve some comfort on this. Traffic Regulation Orders (TRO's) will also need to be sought to enable delivery of the proposed LCWIP scheme elements.
- Development of an MOU and Funding Agreement with Norfolk County Council (NCC) to oversee delivery of LCWIP scheme elements.

Project Theory of Change

Town Board Priority

Sustainably Connected Town.

Rationale

- Connectivity between different areas of the town is poor, leading to congestion, poor air quality and lower footfall.
- Physical connection from rail/bus station through to the historic core is poor and cannot cope with modern day traffic in the town centre, creating tailbacks on the outskirts and leads to missed opportunities to capitalise on the visitor offer.
- Feedback received from the LCWIP survey (2020)

Inputs

- Priority schemes identified in the Local Cycling & Walking Infrastructure Plan (LCWIP),
- Nar Ouse EZ Active Travel Hub;
- Baker Lane Active Travel Hub; and
- Travel Plan Fund.

mpacs

Outputs

- Total Length of 1.555km of new cycle ways.
- Total length of 5.632km of pedestrian paths improved.
- At least 6 alternative fuel charging/re-feulling points
- Up to 50 new out of town car parking spaces
- 48 cycle parking spaces
 - •2 new transport nodes with new multimodal connection points

Outcomes

- Improve affordability, convenience, reliability and sustainability of travel options to and from places of work and places of interest (especially shops and amenities).
- Reduce congestion within the town

Impact

- Creation of a cleaner and greener town.
- Reduced reliance on car travel.
- Increased uptake of active travel.
- Improved health and wellbeing for residents.

STAKEHOLDERS

The Borough Council of King's Lynn and West Norfolk (BCKLWN or the Borough Council) and Norfolk County Council are working in partnership to deliver the package of schemes proposed within the ACC Town Deal project. The Borough Council are the lead organisation and accountable body for this partnership. The partners are working hand-in-hand with the King's Lynn Town Deal Board (KLTDB) to deliver this pivotal part of the £25 million vision for the town.

A Project Board (the Board) has been set up to oversee and manage the delivery of the ACC project. The Board members represent the King's Lynn Town Deal Board, Borough Council of King's Lynn & West Norfolk (accountable body) and Norfolk County Council. Board Membership is detailed below:

King's Lynn Town Deal Board

Chair: Graham Purkins, Merxin Ltd Vice Chair: Michael Baldwin, Bank House

Member

MP James Wild, North West Norfolk Cllr Richard Blunt, BCKLWN Lorraine Gore, BCKLWN Cllr Graham Middleton, BCKLWN The Rt Revd Dr Jane Steen, Bishop of Lynn

David Pomfret, College of West Anglia Rik Martin, Community Action Norfolk Vicky Etheridge, Discover King's Lynn Brandan Legrove, Greenyard Frozen UK Andrew Stevenson, Hawkins Ryan Solicitors Lisa Roberts, New Anglia LEP Cllr Nicholas Daubney, Norfolk County Council James Fowler, Uptech Ltd Laura Skaife-Knight, Queen Elizabeth Hospital **NHS Foundation Trust**

Town Deal Programme Board

Lorraine Gore, Chief

Executive, BCKLWN

BCKLWN Senior Team

Debbie Gates Geoff Hall Duncan Hall

Matthew Henry David Ousby Michelle Drewery **BCKLWN Officers**

Alexa Baker Jemma Curtis Vanessa Dunmall

Ged Greaves

NCC Senior Team Vince Muspratt

New Anglia LEP Lisa Roberts

Active and Clean Project Board

Chair: Brandan Legrove, Greenyard Frozen

Project Sponsor: David Ousby, BCKLWN

Members:

Cllr Nicholas Daubney, NCC Cllr Sam Sandell, BCKLWN

Lead BCKLWN officer reporting: Jason Richardson - Project Manager

Lead NCC officer reporting:

Ian Parkes, NCC

The Project Board will work towards a common purpose to;

- Promote a shared vision for the project; and
- Contribute to the evolution of all aspects of the project

Public consultation was undertaken during 2020 in support of the LCWIP 2020. 424 respondents took part with a survey completion rate of 91%. Survey responses have informed the definition of scope and interventions which have been included within this project. A summary of survey responses received is provided below:

Leisure: the primary purpose for walking and cycling in the King's Lynn area is for leisure. Whether this is to keep fit, visit green spaces, or go shopping/visit the town centre, people are walking and cycling as a leisure activity.

- **Safety**: a thread running throughout the feedback is a theme of safety. Respondents want to be safe when they're walking or cycling, be this through safe routes, better lighting, or better storage and security. This appetite for safety suggests this is a need that is not being completely met currently.
- Routes, paths, pavements: a key improvement that respondents want to see is to the routes, paths, pavements they use – the condition and availability of what walkers and cyclists travel on is of importance and a priority for improvement.

Programme specific stakeholder engagement has also included the following activities:

- ACC inception meetings with BCKLWN Councillors and the Regeneration and Development Panel.
- Regular ACC development and review meetings with BCKLWN Councillors and Regeneration and Development Panel.
- Stakeholder engagement meetings with key stakeholders including;
 - o KL Bicycle User Group;
 - o NHS:
 - Education partners;
 - o Public transport teams; and
 - Local businesses

A copy of the Stakeholder map is included in the Appendix 3.

ECONOMIC CASE

ECONOMIC CASE

INTRODUCTION

The Economic Case demonstrates the public value for money of the preferred option to society, including wider social and environmental effects. This is demonstrated through a Value for Money (VfM) assessment of the preferred option.

APPROACH TO ECONOMIC CASE

The approach taken to the Economic Case is based on a combination of quantitative and qualitative analysis designed to accurately reflect the proposal for the ACC project.

The quantitative VfM assessment focusses on the key benefits of improving the active travel network for King's Lynn through the delivery of priority schemes within the LCWIP, delivery of Nar Ouse and Baker Lane travel hubs and the roll out of Active Travel Plans. The quantitative assessment has been produced using the DfT's Active Mode Appraisal Toolkit (AMAT) and follows an appraisal period of 20 years, with all costs and benefits discounted to 2010 prices.

ECONOMIC BENEFITS

The ACC programme will encourage local people to choose active travel, producing environmental benefits from a reduction in private vehicle use, supporting health and wellbeing, and helping to reduce congestion on the local road network. This project acknowledges the rural nature of west Norfolk and focuses on improving the walking and cycling network for those who can choose to travel on foot or by bike, and promoting greater use of public transport. ACC will create connections with all the other Town Deal projects.

Given the strategic context of the scheme benefits, all interventions been quantified using the Active Mode Appraisal Toolkit (AMAT) to help demonstrate the project's value for money arguments. AMAT estimates and reports scheme impacts on active modes (walking and cycling), following guidance from WebTAG unit A5-1. The entire scheme has been appraised, including all the input elements as set out below:

- Priority schemes identified in the LCWIP;
- Nar Ouse Enterprise Zone Active Travel Hub;
- Baker Lane Active Travel Hub; and
- Travel Plan Fund.

AMAT calculates the economic impacts of the following;

- Physical activity benefits from increased walking and cycling;
- The benefits of reducing absenteeism as a result of improved health from greater levels of physical activity:
- Journey quality benefits to those using the space;
- Environmental impacts from the reduction in private vehicle use;
- Indirect tax impacts such as on fuel duty; and
- Congestion impacts from the modal shift away from private vehicles.

The Propensity to Cycle Tool (PCT)¹¹ has been used to estimate a baseline value for cyclists within the study area. The PCT is based on 2011 census travel to work data. As the PCT 2011 value only accounts

_

¹¹ https://www.pct.bike/

for commuting trips, in line with guidance released as part of the 2021/22 DfT Active Travel Fund, this initial value will be multiplied by 6 to account for all trip types and return trips.

To grow the baseline demand data to the scheme opening year, the default background growth rate in AMAT (0.75% growth per annum) has been used.

Baseline demand for walking trips has been estimated using footfall data from Datscha, operated by ESRI. Datscha utilises mobile phone data to track footfall across individual streets. Data was collected for each of the LCWIP routes and around each travel hub.

The uplift in cycling resulting from this scheme has been assumed to be 20%. This is based on Approach 1 (Comparative Study) of the three main approaches as outlined in TAG A5.1 for forecasting the demand uplift resulting from improved infrastructure for cyclists. The lower bound uplift estimate has been taken due to the relatively small cycling infrastructure proposals within the scheme.

The uplift in walking has been assumed to be 30%, this is based on findings from similar projects delivered in Sheffield, Coventry and Stoke-on-Trent among other places that reported an uplift in footfall along major thoroughfares of between 25% and 35% following the delivery of a similar active mode intervention. These findings were reported in The Living Street's (2018) report, The Pedestrian Pound: The business case for better streets and places12.

In order to be cautious, it was assumed that only 10% of journeys would use the new active mode infrastructure. The following standard TAG assumptions have been applied:

Table 5: AMAT Assumptions and Sources

Variable	Value	Unit	Source
Cycling			
Average length of journey	5.48	Km	National Travel Survey Data 2017
Average Speed	15	Km/h	National Travel Survey Data 2016
Proportion using the scheme to commute to work	34.3%	%	National Travel Survey Data 2017
Proportion otherwise using a car	11.0%	%	Literature Review carried out by RAND Europe/Systra for DfT
Proportion otherwise using a taxi	8.0%	%	Literature Review carried out by RAND Europe/Systra for DfT
Walking			
Average length of journey	1.07	Km	National Travel Survey Data 2017
Average Speed	5	Km/h	National Travel Survey Data 2016
Proportion using the scheme to commute to work	56.4%	%	Assumption from illustrative case study in TAG
Proportion otherwise using a car	11.0%	%	Assumed to be the same as cycling diversion factors
Proportion otherwise using a taxi	8.0%	%	Assumed to be the same as cycling diversion factors

A decay rate of zero has been assumed, in line with standard TAG assumptions. The scheme has been appraised over a 20-year period, beginning in 2022 once the scheme has been completed.

AMAT estimates net present value of benefits totalling £13,198,494. The breakdown of these benefits and disbenefits is detailed in the table below:

¹² The Living Street, 2018, *The Pedestrian Pound: The business case for better streets and places*, Available at: https://www.livingstreets.org.uk/media/3890/pedestrian-pound-2018.pdf

Table 6: AMAT benefits and disbenefits

Present Value Benefit (2010 Prices)
£162,136
-£950
£28,489
£4,304
£1,899
£6,406
£3,627,481
£536,875
£8,849,224
-£18,320
£13,198,494
£3,842,093

Source: AMAT, figures may not sum due to rounding



Inflation was removed from the above costs, in line with HMT Green Book guidance. To the above costs, Optimism Bias of 20% was applied. This rate of optimism bias is the mean value for standard UK road projects, which at this stage can be as low as a 1% cost uplift¹³; this rate was conservatively selected to account for the current high level of construction inflation. Costs have been discounted at 3.5% per annum to 2010 prices as used in the AMAT tool in accordance with DfT appraisal guidance.

Based on the above, present value cost of this scheme in 2010 prices is £3,842,093.

VALUE FOR MONEY ASSESSMENT

There are two key metrics set out in the DLUCH appraisal guidance that can be used to assess quantitative element of VfM: the calculation of Benefit Cost Ratios (BCR), which simply show the ratio of benefits to costs; and the Net Present Social Value (NPSV), which represents the present value of benefits less the present value of costs. A BCR of above 1 and a positive NPSV indicates that the intervention option under consideration represents VfM. The higher the BCR, the higher the overall VfM (not taking into account non-monetised costs and benefits). The formulae for these two metrics are shown below. The BCR is calculated using the following formula:

$$BCR(intervention\ option) = \frac{Benefit\ (intervention\ option) - Benefit\ (do\ nothing)}{Cost\ (intervention\ option) - Cost\ (do\ nothing)}$$

The NPSV calculates the difference between the net marginal benefit and the net marginal costs:

NPSV (intervention option) = Net Benefit (intervention option) - Net Cost (intervention option)

Where:

¹³ HMT Green Book, Supplementary Green Book Guidance, Optimism Bias, Table 1.

 $Net\ Benefit\ (intervention\ option) = Benefit\ (intervention\ option) - Benefit\ (do\ nothing)$

And,

 $Net\ Cost\ (intervention\ option) = Cost\ (intervention\ option) - Cost\ (do\ nothing)$

Value

The results of the VfM assessment for the preferred option are outlined in the table below. The VfM assessment for the ACC project shows a BCR at 3.25. This option therefore demonstrates 'high' VfM.

The BCR of this project, under the core appraisal scenario is 3.44.

Table 8: Value for Money Assessment Summary

(£m, discounted, 2010 prices)		
Total Economic benefits	£13,198,490	
Total Cost (Including Optimism Bias)	£3,842,093	
Net Present Social Value	£9,365,397	
Benefit-Cost Ratio (BCR)	3.44	

Sensitivity analysis

Value for money assessment

Two sensitivity tests have been produced to stress test the analysis, to better understand the assumptions that drive the benefits appraisal:

- **Sensitivity Test 1:** Higher costs, increasing the optimism bias to 50%
- Sensitivity Test 2: Uplift for cycling is reduced from 20% to 15% and for walking from 30% to 20%.

Tests 1 and 2 result in a BCR of 2.75 and 3.08 respectively. The tests are applied in order to test the sensitivity of the value of money to the assumptions made in this scheme.

Table 9: Value for Money Assessment Sensitivities

Value for money assessment (£m, discounted, 2010 prices)	Scheme – Core scenario	Sensitivity Test 1	Sensitivity Test 2
Total Economic Benefits	£13,198,490	£13,198,493	£11,827,394
Total Cost (Including Optimism Bias)	£3,842,093	£4,802,854	£3,842,093
Net Present Social Value	£9,356,397	£8,395,639	£7,985,301
Benefit-Cost Ratio (BCR)	3.44	2.75	3.08

Sensitivity tests illustrate that the BCR is suitably robust that even if the user numbers are reduced or the cost is higher, we still obtain a positive benefit.

NON-QUANTIFIED BENEFITS

In addition to the quantified benefits of this scheme, the infrastructure delivered by this scheme is likely to support economic growth within King's Lynn town centre. The enhancements to public transport accessibility resulting from this scheme will enable a greater number of people to access the town centre from surrounding areas. The increased accessibility will enable an increase in activity within Kings Lynn, which will support local businesses by providing access to a larger group of potential customers. The increase in activity as a result of this scheme could lead to increased spending in local businesses, especially benefitting retail and food and beverage businesses which in turn will support the visitor economy and recreation within King's Lynn.

The enhanced accessibility from this scheme will also support an increase in the labour market catchment both for King's Lynn and for surrounding areas. The increased ability to travel, using the upgraded infrastructure, can attract and support more people to use the public transport and active travel

networks to and from King's Lynn to access employment. The effect of this may be to make King's Lynn more attractive to businesses looking to establish in a suitable location or those looking to relocate or expand. This can attract new and higher value businesses to King's Lynn, driven by the enhanced active travel connectivity, providing access across the town and making the town a safer and more attractive place to live and work.

The uplift in social outcomes of delivering these projects is key to levelling up opportunities for King's Lynn. The improvements will ensure King's Lynn town centre is characterised by accessible and high-quality environments, removing outdated and poorly maintained infrastructure whilst developing facilities that will support an improved sense of wellbeing, safety, and inclusivity for the whole local community.

Investment will also help address inequalities across the borough. Improved infrastructure will support access to the town for employment and amenities in a more affordable way. This will improve access to opportunities for all, including King's Lynn's most deprived wards. The importance of affordable travel is becoming ever more important as a result of the cost-of-living crisis.

The work will deliver a step change in the environment of the urban centre of King's Lynn, improving the quality of the environment and bringing new investment and opportunity to the town.

SUMMARY

The Economic Case presents an appraisal of the ACC project that was prioritised for investment in the King's Lynn Town Deal. It has been estimated that the preferred option **produces a BCR of 3.44 representing high VfM.** The benefits quantified for the scheme are conservative and utilised regularly applied methodologies.

FINANCIAL CASE

COMMERCIAL CASE

COMMERCIAL CASE

INTRODUCTION

This section examines the approach to procurement and delivery for the ACC programme. Each project element is set out in turn to explicitly define the proposed procurement route for each element.

The project will be procured and delivered by the Borough Council of King's Lynn and West Norfolk (BCKLWN) and Norfolk County Council (NCC).

In order to deliver the scheme outputs and ensure commercial viability, the Procurement Strategy and methodology will be assessed against the following objectives:

- Deliver the project in accordance with assigned budget and timescales and to the agreed project specification.
- Ensure continued engagement with contractors and stakeholders throughout planning and through to project delivery to ensure the scheme remains valid, current and viable.
- Deliver infrastructure outputs within construction design standards that will be defined within the future contract with construction providers.
- Reduce risk to a level that is as low as reasonably practicable by obtaining contractor input to risk
 management and appraisals, including mitigation measures, to capitalise at an early stage on
 opportunities to reduce construction risk and improve outturn certainty thereby reducing risks.

COMMERCIAL DELIVERABILITY

The accountable body for the project is BCKLWN. NCC is a key project partner.

The Active Travel Hub and Travel Planning works are to be managed & procured by the BCKLWN. LCWIP elements will be delivered by NCC in accordance with a legal funding agreement which is currently being developed.

Experience/track record

The Borough Council and the County Council both have an extensive track record of managing capital infrastructure projects. The Borough Council has a strong track record of both managing and investing in new and existing infrastructure. Evidence of the Borough and County Council's capability to successfully deliver projects of a similar scale and complexity includes; Lynnsport car park, Tuesday Market Place, Saturday Market Place, and NORA housing.

Council staff are experienced in both developing and managing infrastructure projects.

Procurement approach

The council's Contract Standing Orders sets clear rules for the procurement of goods, works and services for the council. The rules should ensure that the council is fair and accountable in its dealings with contractors and suppliers.

Market testing

BCKLWN has good experience of working with contractors of the relevant size and skill set over the last 10 years to deliver the ATH's and believes there is healthy competition between available contractors. NCC has well established working relationships with preferred contractors who have demonstrable experience of delivering schemes of a similar scale and complexity as LCWIP within the same geographical context.

Procurement Risk

Management of procurement risk is overseen by the ACC Project Board and monitored at detailed level by the Project Team. The ACC Project Board meets every three weeks. Risks are identified by the team and documented on the Risk Register (picked up by the highlight reports) and escalated and dealt with at the appropriate level (Project Board, Programme Board, Town Deal Board).

Roles and Responsibilities

These are set out in the Management Case but in summary, at the organisational level the roles and responsibilities for the capital phase are as follows:



PROCUREMENT STRATEGY

The Borough Council will be the lead responsible organisation for the procurement of; Nar Ouse Active Travel Hub, Baker Lane Active Travel Hub and Active Travel Plans. NCC be responsible for procurement of LCWIP.

The Borough Council's Procurement Strategy (2018-2021) sets out the strategic approach to procurement of the council's capital and revenue spending, aligned with the National Procurement Strategy in regard to;

- 1. Making Savings
- 2. Supporting the Local Economy
- 3. Demonstrating Leadership
- 4. Modernisation.

The Commercial Case sets out the preferred procurement strategy for each of the project elements. This has been informed by an options appraisal process which has considered criteria noted above in the selection and implementation of procurement options.

The key project elements and procurement approaches are as follows:

Project Element	Procurement process	Rationale for Selection of Preferred Procurement Option	
Nar Ouse Active Travel Hub and Baker Lane Active Travel Hub	Open tender	Existing Frameworks have been deemed to be an inappropriate procurement route due to the bespoke nature of Active Travel Hubs. Open Tender offers a larger amount of flexibility as BCKLWN can determine the contractor requirements and award criteria to ensure the appointed contractor has sufficient experience in the delivery of schemes of a similar scale and complexity. A high level of competition will also lead to competitive rates and added value proposals.	
LCWIP	Existing Framework	Design and Engineering Services will be delivered through NCC's Highways and Related Services Contract B. TARMAC will be appointed via NCC's existing Highways and Related Services Contract A to deliver the scheme. Appointment via the existing framework will expedite the procurement process whilst also reducing the costs which would be associated with an Open Tender procedure. The suitability of WSP and TARMAC to deliver works of this kind has been assessed prior to Framework Award. TARMAC and WSP have extensive experience in the delivery of schemes of a similar scale and complexity. TARMAC and WSP also have a demonstrable track record of the delivery of similar schemes within this geographical area.	
Active Travel Plan	Direct Award via Exemption	Mobilityways will be appointed via direct award to undertake travel planning work. Mobilityways are already working within the county and area on such projects with other local government organisations. Options appraisal has identified that Mobility Ways is both the most appropriate and costeffective solution within the area for the following reasons: • Mobilityways have an established record of engaging with employers to achieve modal shift and reduce carbon emissions. Their parent company Liftshare is a recognised market leader both locally and nationally	
		 with regard to modal shift initiatives. They are based in Norwich and employ local people on their staff in both Suffolk & Norfolk, they also know the area well, are familiar with businesses to be engaged and understand the challenges of living and working in a rural county. 	
		 There is no resource or expertise to undertake this project using BCKLWN officers. Project partners Norfolk County Council have 	
		approached four other organisations to assess market	

	capability, none of these are able to provide an off the shelf carbon commuting tool available for use now and with adequate staffing levels to resource the project.
--	---

Policy measures embedded into the council's procurement strategy include:

- Social value: for larger contracts issues such as 'use of local apprentices' and 'use of local subcontractors' are included as award criteria, and there is a general intent to increase social value through contracts
- 'Social value form': the relevant council procurement officer is obliged to identify improvements in economic, social and environmental well-being for procurements above a certain value
- Equality (Appendix 12, Contract Standing Orders): where relevant to the subject matter
 procurement may take into account equality-related issues. The council's Equality Policy
 encompasses nine 'protected characteristics' Disability, Gender reassignment, Marriage and
 civil partnership, Pregnancy and maternity, Race, Religion and belief, Sex and sexual orientation.

Contract and Payment Mechanisms

Payment mechanisms under UK construction contracts are governed by Part II of the Housing Grants, Construction and Regeneration Act 1996 and the Scheme for Construction Contracts (England and Wales) Regulations 1998. All the forms of contract considered for this scheme have mechanisms which comply with this legislation.

The payment mechanism used is to a large extent determined by the form of contract selected and the level of risk to be apportioned to the parties. The table below sets out the proposed approach to payment for each project element:

Project Element	Payment Framework/Charging Mechanism
Nar Ouse Active Travel Hub and Baker Lane Active Travel Hub	Stage payments as per RIBA Work Stages programme/building contract monthly valuations.
LCWIP	Claimed in arrears, quarterly on receipt of invoices and evidence of scheme delivery/outputs
Active Travel Plan	Stage payments as each ATP delivered.

Contract and Risk Management

The commercial risks are set out in the Risk Register included Appendix 2.

The strategic management of the project during the development and delivery phases will be the responsibility of the Project Board. The Board will be responsible for making key decisions, approving end stage documentation and approving key changes to the project.

The day-to-day contract and risk management of the project will be undertaken by Principal Project Manager, James Grant, supported by Jason Richardson and Ian Parkes.

In addition, support will be provided from the Procurement Team, comprising the Contract and Procurement Manager, Procurement Officer, Trainee and new post of Contract and Procurement

Manager. This team will support the project through the award of the framework contract, financial due diligence checks on main contractor, sub-contractor and supply chain, and monitoring/review of contract KPIs, reporting regularly to Project Sponsor.

MANAGEMENT CASE

MANAGEMENT CASE

INTRODUCTION

The Management Case for the ACC project will outline the approach to deliverability, timescales and responsibilities. The Borough Council and County Council's collaborative approach to project management is based on a clear structure with lines of accountability running throughout the delivery team, connecting each part of the team to senior leadership by the project sponsor, enabling monitoring of progress, accountability and the ability to escalate issues where required through the Towns Fund Programme Board.

PROJECT MANAGEMENT

A multi-disciplinary Project Team from across the Borough and County council has been formed to manage and deliver the project. The experience of the key Project Team members is set out below:

Jemma Curtis, Borough Council of King's Lynn & West Norfolk, Regeneration Programmes Manager

Jemma is the lead for the King's Lynn Towns Fund programme and responsible for the coordination and preparation of the Towns Fund Business cases, ensuring the investment priorities for all Towns Fund projects is in line with the overall vision and objectives for King's Lynn agreed by the Town Deal Board. Jemma has experience of planning, managing, and delivering a wide range of regeneration projects including a successful £1.2m restoration of the Hunstanton Heritage Gardens in 2017 and the £2m St Margaret's Townscape Heritage Initiative from 2014-2019.

David Ousby, Borough Council of King's Lynn & West Norfolk, Assistant Director, Project Sponsor

David is the Project Sponsor and is responsible for project assurance, authorising expenditure within delegated levels of authority and will act as the ultimate client representative for the scheme on behalf of the Town Deal Board. David is a Chartered Commercial Property Surveyor and a Chartered Member of the Institute of Housing. David has over 40 years of experience of procuring and delivering complex developments including housing, education, commercial and leisure uses. He is currently responsible for the Councils £100m Major Projects programme across the borough delivering housing and mixed-use developments.

James Grant, Borough Council of King's Lynn & West Norfolk, Principal Project Manager James is the Principal Project Manager and will be responsible for the overall management of the ACC Programme. James will manage the programme broadly based on the principles of APM project management methodology. James will have authority to make decisions within the project's agreed targets. James has over 15 years of experience of delivering capital projects for the Council.

Jason Richardson, Borough Council of King's Lynn & West Norfolk, Project Officer
Jason is the Project Officer and will be responsible for the day-to-day co-ordination of the Active Travel
Hub and Travel plan components of the ACC Programme. Jason's responsibilities will include project
reporting and programme support. Jason is currently overseeing the Councils delivery of the Nar Ouse
Enterprise zone comprising of a circa £20m infrastructure and premises development on a brownfield
site. Jason's track record of successful project delivery includes; Sail the Wash Coastal Communities
fund project, Chatteris Leisure development, Heritage Lottery Fund projects and alike.

Ian Parkes, Norfolk County Council, LCWIP Project Manager

Ian will be Project Manager for the LCWIP elements of the programme. Ian will be responsible for the day-to-day management of the LCWIP interventions. Ian will be responsible for reporting on the progress of the LCWIP interventions. Ian will have authority to make decisions within the project's agreed targets.

lan is an experienced Project Manager and Transport Planner and has extensive experience in the delivery of schemes of a similar nature to LCWIP.

Matt Hayward, Norfolk County Council, Lead Projects Manager- Active Travel

Matt will support Ian with the reporting for the LCWIP schemes and is the lead officer for the County Council for wider LCWIP development. Matt is an experienced project manager with over 10 years of experience managing large capital and revenue projects.

Ed Parnaby, Norfolk County Council, Active Travel Team Leader

Ed will work alongside Matt and Ian with the Active Travel Team to ensure joined up delivery with complementary capital and revenue projects as well as acting as a key liaison with Active Travel England to ensure scheme compliance with the latest Active Travel guidelines such as the Local Transport Note 1/20.

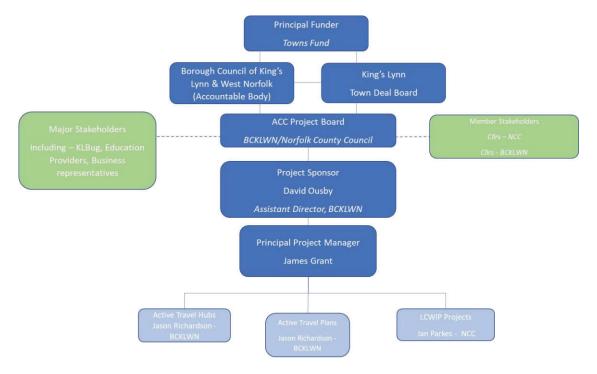
In addition to the core Project Team, BCKLWN has the in-house skills and track record to be able to successfully deliver this project through the Corporate Projects team comprising:

- 1 no. Principal Project Manager, MCIOB qualified, with 15+ years experience delivering Capital projects for the Council;
- 2 no. project officers, each with 5+years experience of delivering Capital projects;
- 1 no. Clerk of works, with 3+ years experience of delivering Capital Projects; and
- 1 no. project support, with 15+ years experience as a support officer for the Council.

This team will support the project through controlling the cash flow forecast, Risk Register and change control log, providing regular reports to the Project Sponsor. The team is currently delivering a Major Housing Project with a capital budget of circa £100m across 7+ Housing and mixed-use developments.

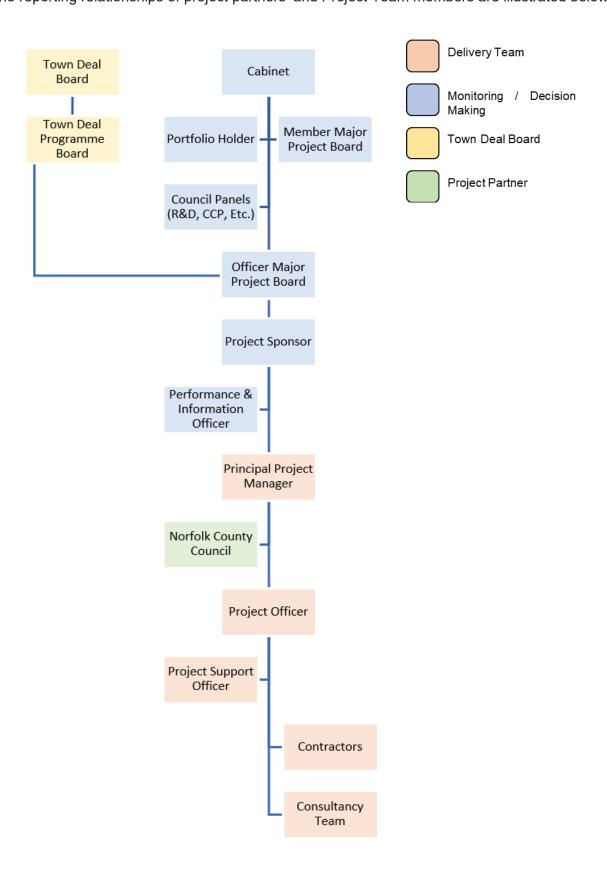
In addition, support will be provided from the Procurement Team, comprising the Contract and Procurement Manager, Procurement Officer, Trainee and new post of Contract and Procurement Manager. This team will support the project through the award of the framework contract, financial due diligence checks on main contractor, sub-contractor and supply chain, and monitoring / review of contract KPIs, reporting regularly to Project Sponsor.

The proposed governance structure is illustrated below:



Current Project Reporting

The reporting relationships of project partners' and Project Team members are illustrated below:



Roles and Responsibilities

The strategic management of the project during the development and delivery phases will be the responsibility of the Project Board. The Board will be responsible for making key decisions, approving end stage documentation and approving key changes to the project.

The day-to-day management of the project will be undertaken by Principal Project Manager, James Grant. James will manage the project broadly based on the principles of APM project management methodology. Further support will be provided by the wider project team. Throughout the development and delivery phases, project teams will meet on a monthly basis and report formally to the Project Board through the Principal Project Manager.

The Principal Project Managers, James Grant, has authority to make decisions within the project's agreed targets. The Project Sponsor, David Ousby, has the authority to authorise decisions within the agreed tolerances. This must be reported to the project board at the next planned meeting. The Project Board has the authority to extend the project, in consultation with the Project Sponsor and Portfolio Holder, outside of the project tolerances.

The Project Board will require the project to be reviewed at key stages during its progress. The purpose of the reviews is to:

- Provide materials so that the board are kept adequately informed
- Ensure that the project has developed appropriately since the last stage
- Check that the project continues to deliver against all key objectives and is delivering maximum value
- Ensure that all inputs are being co-ordinated
- Determine that outputs are being achieved in accordance with expectation and contractual requirements
- Demonstrate that the project is on track in terms of quality, programme and cost.

To this effect the Project Team will need to provide reports, drawings, schedules etc in accordance with contractual duties and in such a format as appropriate to the stage as agreed with the Principal Project Managers. Key Stage approvals will generally follow the RIBA stages of work.

At a scheme specific level, the axis of the reporting cycle will be the monthly Project Team Meeting, which will deal with all management and operational issues of the capital project.

All appointments and contracts (consultants and contractors) will be procured and let in strict accordance with the Borough Council of King's Lynn and West Norfolk Contract Standing Orders (November 2019)¹⁴.

¹⁴ Procurement rules documents | Borough Council of King's Lynn & West Norfolk (west-norfolk.gov.uk)

PROJECT ORGANISATION AND GOVERNANCE

The Active and Clean Connectivity project with be governed through existing organisational structures in place at the Borough Council and those established to oversee the King's Lynn Town Deal.

To monitor performance the project reports fortnightly to the Town Deal Programme Board, chaired by the Chief Executive of the Borough Council (as the accountable body) to monitor progress on project delivery, ensuring outputs are on track, evidenced, reported, and evaluated in accordance with the Towns Fund Monitoring and Evaluation Framework.

To provide oversight on the strategic alignment and achievement of expected outcomes, the project will report regularly to the King's Lynn Town Deal Board, the representative body for the Towns Fund programme. Project assurance for the Project will take the form of regular progress updates and meetings between the BCKLWN and the contractors procured to deliver the project works.

This structure is illustrated in the organogram presented above. Further details on the roles and responsibilities of the different organisations are set out below:

Organisation	Role	Responsibility
DLUHC - Towns Fund	Funder	Responsibilities
BCKLWN	Accountable Body	Ensure delivery of project vision and compliance in accordance with funders and statutory requirements.
NCC	Partner	Ensure delivery of LCWIP elements of the project.
Town Deal Board	Approval	Monitor, assurance, sign off
Town Deal Programme Board	Accountable Body	Monitor, assurance, sign off
ACC Project Board	Executive Board	Monitor, assurance, sign off
Project Team		Project delivery, fundraising
Senior Project Manager		Set up, commissioning, resource management

Project Team and Board Membership is detailed below:

King's Lynn Town Deal Board

Chair: Graham Purkins, Merxin Ltd Vice Chair: Michael Baldwin, Bank House

MP James Wild North West Norfolk Cllr Richard Blunt, BCKLWN Lorraine Gore, BCKLWN Cllr Graham Middleton, BCKLWN The Rt Revd Dr Jane Steen, Bishop of Lynn David Pomfret, College of West Anglia Rik Martin, Community Action Norfolk Vicky Etheridge, Discover King's Lynn Brandan Legrove, Greenyard Frozen UK Andrew Stevenson, Hawkins Ryan Solicitors Lisa Roberts, New Anglia LEP Cllr Nicholas Daubney, Norfolk County Council James Fowler, Uptech Ltd Laura Skaife-Knight, Queen Elizabeth Hospital NHS Foundation Trust

Town Deal Programme Board

Chair:

Lorraine Gore, Chief Executive, BCKLWN

BCKLWN Senior Team Debbie Gates

Geoff Hall Duncan Hall

Matthew Henry David Ousby

Michelle Drewery

BCKLWN Officers

Alexa Baker Jemma Curtis Vanessa Dunmall Ged Greaves

NCC Senior Team Vince Muspratt

New Anglia LEP Lisa Roberts

Active and Clean Project Board

Chair: Brandan Legrove, Greenvard Frozen

Project Sponsor: David Ousby, BCKLWN Members:

Cllr Nicholas Daubney, NCC Cllr Sam Sandell, BCKLWN

Lead BCKLWN officer reporting: Jason Richardson - Project Manager

Lead NCC officer reporting: Ian Parkes, NCC

Project Team

Members:

Project Sponsor, BCKLWN Principal Project Manager, BCKLWN 2 x Project Officers, BCKLWN Principal Project Surveyor, BCKLWN

BCKLWN support:

Regeneration Programmes Manager Regeneration Project Officer Project Accountant

Regeneration and Economic Development Support Officer

NCC support:

Principle Transport Planner, NCC Active Travel, Lead Projects Manager, NCC 2 x Active Travel Project Officers, NCC Highways Design, NCC

ASSURANCE

David Ousby (Assistant Director at BCKLWN and Project Sponsor) will be responsible for project assurance, authorising expenditure within delegated levels of authority and act as the ultimate client representative for the scheme on behalf of the Town Deal Board. The Project Sponsor and the Town Deal Board will receive regular progress updates from the Project Board and Team to enable assurance and scrutiny of project delivery to be undertaken. This will include:

- Financial monitoring, of spend against the agreed schedule and budget
- The physical delivery of the project against the project's objectives set out in the business case
- The delivery of the project against the agreed schedule.

SCOPE MANAGEMENT

The scope of the Active and Clean Connectivity project is as set out in the Strategic Case. Any changes to the defined scope will be escalated to the Project Sponsor and the Programme Board to determine whether these are justified for escalation to the Town Deal Board and DLUHC. DLUHC will determine if a project adjustment form is required to amend the scope of the project and approve accordingly. Once the final scope is agreed it will be for the council to manage and there will be no scope for project adjustment from DLUHC.

PROGRAMME MANAGEMENT

Programme's for each of the component Active and Clean Connectivity schemes are provided below. The financial profiling for the project set out in the Financial Case has been aligned with programmes as set out below.

No other Town Investment Plan projects are directly dependant on the delivery of the Active and Clean Connectivity project.

Active Travel Hub

֚֚֡֞֞֓֓֓֓֓֓֓֓֓֓֓֓֓֜֜֜֓֓֓֓֡֓֜֓֡֓֡֓֜֜֜֜֡֓֓֡֓֡֓֡֓֡֡֡֓֜֡֓֡֡֡֡֡֡																		
	Construction Programme				Jan	Feb	Mar	April	May	nnſ	Int	Aug	Sep	Oct	_	Nov	Dec	Jan
QI	Active Travel Hub	Start	Duration	Finish														
1	Planning Application	03/01/2023	85d	01/05/2023														
2	Planning Application Collation and Detemrination Period	03/01/2023	85d	01/05/2023														
3	Phase 1 Tender (Start date TBC)	02/02/2023	30d	12/06/2023														
4	Tender Period	02/02/2023	30d	12/06/2023														
2	Phase 1 Construction (Start date TBC)	13/06/2023	155d	23/01/2024														
9	Design	13/06/2023	8w	07/0823														
7	Site Set up and Clearance	08/08/2023	ŹW	21/08/2023														
8	Stats	22/08/2023	2w	04/09/2023														
6	Excavation to Formation	22/08/2023	4w	18/09/2023														
10	Drainage, ducts and foundations	19/09/2023	4w	16/10/2023														
11	M&E First Fix / Infrastructure	17/10/2023	ŹW	30/10/2023														
12	Road Build up to base level	31/10/2023	2w	13/11/2023														
13	Building Erection and Fit Out	17/10/2023	8w	11/12/2023														
14	Kerbs and Edgings	14/11/2023	3w	04/12/2023														
15	M&E Second Fix inc Lighting columns and car chargers	05/12/2023	ŹW	18/12/2023														
16	Surface Finishes and white lining	19/12/2023	1w	02/01/2024														
17	Landscaping	03/01/2024	1w	09/01/2024														
18	Bus Laybys	10/01/2024	2w	23/01/2024														

LCWIP

il																					
	Town Deal LC	Town Deal LCWIP schemes			Q4 2022	Q1 2023	Q2 2023	Q3 2023	Q4 2023	Q1 2024	Q2 2024	Q3 20234	Q4 2024	Q1 2025	02 2025	Q3 2025	Q4 2025	Q1 2026	Q2 2026	03 2026	Q4 2026
Ω	0	Start	Duration	Finish																	
1	1 Scheme development	0,4 2022	18 months Q1 2024	0,1 2024																	
2	2 Feasibility and surveys																				
3	3 Scheme design	Q2 2023	24 Months Q1 2025	01 2025																	
4	4 Design																				
2	5 Construction/Implementation		Q4 2023 30 Months Q1 2026	01 2026																	
9	6 Construction																				

Travel Plans

Sept. 20 Oct. 20 Nov. 22 Dec. 22 Jan. 23 May 23					_		f			ŀ	ŀ	ľ				ŀ	ŀ	ŀ			-	ŀ		
Shrt Duration 13/66/2022 13/66/2022 13/66/2022 04/12/2022 04/12/2022 04/04/2023 13/03/2023 04/04/2023		Travel Plans Draft Delivery Programme			Jun-	.22	Jul-22	Aug-22	Sep-2.		Oct-22	Nov-22	Dec-22	Jan-23	Feb-			pr-23	May-23	Jun-23	Jul-23		Aug-23	Sep-23
13/06/2022 01/10/2022 01/10/2022 01/10/2022 01/10/2022 01/00/2023 13/00/2023 01/00/2023 01/00/2023 01/00/2023 01/00/2023	A	ctive Travel Plans																						
03/01/022 01/10/202 01/10/202 01/10/202 31/01/202 01/03/203 13/03/203 01/04/203 01/04/203 01/04/203	Initial	Business Engagement	13/06/2022	31/08/20	777																			
04/10/2022 04/12/2022 04/01/2023 34/01/2023 04/04/2023 04/04/2023 04/04/2023 04/04/2023	Business signed	1 up to scheme and Data Sharing	03/01/2022	30/09/20	222																			
0,112/2022 0,0,0,12033 3,40,1/2022 0,0,0,3/203 1,30,3/203 0,0,0,4/203 0,0,0,6/203 0,0,0,6/203	Business St	aff travel Audit by post code	01/10/2022	31/12/20	777																			
04/01/2023 31/01/2022 04/04/2023 04/04/2023 04/04/2023 04/04/2023		Result analysis	01/12/2022	31/12/20	777																			
3401/2022 01/03/2023 01/04/2023 01/04/2023 01/06/2023 01/08/2023		Travel Survey	01/01/2023	31/01/20	233																			
01/03/2023 133/03/2023 01/04/2023 01/06/2023 01/08/2023	AcelCe	ritifaction for each employer	31/01/2022	28/02/20	23																			
13/03/2023 01/04/2023 01/04/2023 01/06/2023 01/08/2023	Deliv	er personalised travel plans	01/03/2023	31/03/20	123																			
01/04/2033 01/04/2033 01/08/2033 01/08/2033	dentify incentives w	vith greatest impact on behavioural change	13/03/2023	31/03/20	123																			
01/04/2023 01/06/2023 01/08/2023	9	irant Fund Interventions	01/04/2023	30/09/30	123																			
01/06/2023	10	en Grant funding Process	01/04/2023	31/05/20	123																			
		Award Funding	01/06/2023	30/01/20	173																			
		Deliver Schemes	01/08/2023																					

CONSTRAINTS MANAGEMENT

Constraint

Key project constraints are set out below, supported by proposed mitigation measures which will be implemented by the project team.

Proposed Mitigation Measure

Constraint	Proposed Mitigation Measure
Funding – cumulatively the improvements will be an expensive undertaking with limited opportunities for revenue creation and	Feasibility identifies budget including risk allowances and inflationary sums.
will therefore rely on grant funding.	Secure grant funding accordingly with the ability to scale and descale each element of the project.
Planning – The Project Delivery Team will need to secure planning for both Active Travel Hubs.	Procure suitably qualified and experienced consultants to support design and planning application.
Project Team Capacity – The Project Team will need to bridge both NCC and BCKLWN to ensure delivery of all elements.	Procure suitably qualified and experienced consultants to support the project team with scheme development. Consider recruitment of additional staff where appropriate.
	Work closely with NCC on works under an agreed MOU.
Norfolk County Council Asset – The existing and proposed cycling and walking improvements will be a Norfolk County Council Asset and as such will be delivered by NCC teams.	Liaise closely with Norfolk County Council throughout project, from implementation to completion, to ensure both partners requirements are met.
Construction – Construction of all elements of this project need careful coordination to ensure minimum impact on the transport network, including possible temporary loss of parking and cycle storage facilities.	Early consultation with the wider NCC teams required.
The works must be delivered in accordance with the Town Investment Plan timescales.	Sufficient capacity to be included within project programme to accommodate approval processes.
NORA Active Travel Hub site access and road infrastructure.	Careful coordination with existing development of road infrastructure and site development needed to ensure access to site is developed in line with the delivery timetable.

RISK AND OPPORTUNITIES MANAGEMENT

The key risks for the project are as set out in Appendix 2. The Principal Project Managers and the Project Team are responsible for managing risks and opportunities. If any of these risks or opportunities require escalation, they will initially go to the Project Board and then the Town Deal Programme Board for resolution. If wider engagement is required to make decisions that will have a material impact on the project outputs, this will be raised and addressed with the Town Deal Board.

INTERFACES

Delivery of the ACC project has a number of interfaces which will be closely monitored throughout further project development and delivery. BCKLWN is experienced at interface management to support successful project delivery.

- The project has close links to other Town Deal projects delivering within the same area, such as the public realm and MUCH projects.
- The works were identified as part of the King's Lynn LCWIP and link to the wider Norfolk

- Cycling and Walking Infrastructure Plan which is in development.
- Business Rates Pool Funding The project is to be part-funded by Business Rates Pool Funding.
- Nar Ouse Business Park Development NORA Active Travel Hub is located on the Nar Ouse Business Park which is currently under development.

STAKEHOLDER ENGAGEMENT

Stakeholder engagement has taken place through a variety of methods. This has included statutory consultations and focussed scheme specific consultations.

Notably, during the development of the LCWIP wider public consultation took place, supported by the Vision Kings Lynn Walking and Cycling Survey. 424 respondents took part with a survey completion rate of 91%. Survey responses have informed the definition of scope and interventions which have been included within this project. A summary of survey responses received is provided below:

- **Leisure**: the primary purpose for walking and cycling in the King's Lynn area is for leisure. Whether this is to keep fit, visit green spaces, or go shopping/visit the town centre, people are walking and cycling as a leisure activity.
- **Safety**: a thread running throughout the feedback is a theme of safety. Respondents want to be safe when they're walking or cycling, be this through safe routes, better lighting, or better storage and security. This appetite for safety suggests this is a need that is not being completely met currently.
- Routes, paths, pavements: a key improvement that respondents want to see is to the routes, paths, pavements they use the condition and availability of what walkers and cyclists travel on is of importance and a priority for improvement.

Further, ACC specific engagement has included the following activities:

- ACC inception meetings with BCKLWN Councillors and the Regeneration and Development Panel.
- Regular ACC development and review meetings with BCKLWN Councillors and Regeneration and Development Panel.
- Stakeholder engagement meetings with key stakeholders including;
 - KLBug;
 - o NHS;
 - Education partners;
 - o Public transport teams; and
 - Local businesses

A copy of the Stakeholder map is included as Appendix 3.

OPERATION AND MAINTENANCE PHASE

Operation of the Nar Ouse Active Travel Hub once built will be incorporated into the existing function of the Parking Operations and Cleaning teams with BCKLWN.

The Nar Ouse Active Travel Hub will operate as a pay and display car park with charging at a discounted rate. Rates will be agreed at the next stage of project development. Cycle Storage facilities will be incorporated into an existing leisure management system and charged for on a membership basis.

BENEFITS, MONITORING AND EVALUATION

Monitoring and evaluation are essential parts of any infrastructure project. It provides an opportunity to improve performance by reviewing past and current activities, with the aim of replicating good practice in the future and eliminating mistakes in future work. This section outlines the Monitoring and Evaluation Plan for the Active and Clean Connectivity Project.

The current monitoring and evaluation plan is included as Appendix 4. The key indicators are as follows:

- Total Length of new cycle ways delivered.
- Total length of pedestrian paths improved.
- No. of alternative fuel charging/re-fuelling points delivered.
- No. of new or improved car parking spaces
- Change in air quality
- Wider cycling infrastructure such as cycle parking
- No. of new transport nodes with new multimodal connection points
- Estimated carbon dioxide equivalent reductions as a result of support

APPENDIX 2 RISK REGISTER

Current Status	ope and change	sk and No aved No secure change	ocess No in time change	ocess No in time change	y No change	Inderway No s are change	veloped biders are No mation is change	ey No sufficience are change	alysis No change	age Project No
Mitigation Measure	Early engagement with NCC on proposals to secure LCWIP Scope and define projects.	Budgetery figures to inloude risk and inflationary figures. Once aproaved early contractor involvement to secure costings.	Progress with procurement process asap to build in sufficient lead in time for delivery	Progress with procurement process asap to build in sufficient lead in time for spend	Consult planners early on likely conditions/requirements	Early engagement of scheme underway to ensure views and and issues are identifed and addressed.	PK & Communications plan developed to ensure the public & Stakeholders are No informed and the correct information is change being publised.	Ensure Working Group are informed of external market pressures at key stages and determine if interventions should proceed if it is compromises are not acceptable.	Business case and financial analysis regulary reviewed	Procurement route for each stage discussed and assessed with Project
Action	BCKLWN	BCKLWN	BCKLWN	BCKLWN	BCKLWN	BCKLWN	BCKLWN	BCKLWN	BCKLWN	BCKLWN
Lead	BCKLWN	BCKLWN	Regeneration & Economic Development	Regeneration & Economic Development	Regeneration & Economic Development	Regeneration & Economic Development	Regeneration & Economic Development	BCKLWN	Regeneration & Economic Development	Receneration & Economic Development
Proximity	3-6 months	3-6 months	3-6 months	3-6 months	0-6 months	6-12 months	6-12 months	3-6 months	3-6 months	6-12 months
Probability	Low	Medium	Medium	Medium	Low	Low	Medium	Low	Medium	MOI
Impact	Benefit	Cost/Budget	Time/Programme	Benefit	Cost/Budget	Quality	Quality	Quality	Cost/Budget	Cost/Budaet
Catergory	Legal & Regulatory	Economic/Financial/ Market	Organisational/Manag ement/Human Factors	Organisational/Manag ement/Human Factors	Regulatory	Organisational/Manag ement/Human Factors	Strategic/Commerical Quality	Strategic/Commerical Quality	Economic/Financial/ Market	Organisational/Manag ement/Human
Risk Description	Business Case scope agreement	Material price increases	Staff Rescources to develop scheme as 3 required	Staff resources to manage scheme 4 implementation	Planning regulations requirements are prohibitive to develop a deliverable	Stakeholders not consulted or engaged durin scheme development, leading to adverse 8 impact and lack of buy in	Unforeseen third party involvement (new stakeholder requirements) hampers achievement of project objectives	Finandal pressures force project specification compromises leading to reduced capacity to deliver full benefits of the project.	External financial constraints e.g. Brexit, Inflation	Inappropriate procurement route chosen to deliver the project results in adverse impact
Idenitifer	-	2	П	4	9	80	6	10	11	

APPENDIX 3 STAKEHOLDER MAP

	Keep Satisfied	Manage Closely
	MHCLG	Vice Chair TDB – Michael Baldwin
	Town Deal Board	Chair TDB – Graham Purkins
	BCKLWN Planning & Environmental Health	Cllr Middleton – Deputy Leader
	Norfolk County Council	Borough Councillors
		Cllr Bambridge & Cllr Bone – Ward Members
		King's Lynn Area Consultative Committee
		Local media (YLP/EDP/Lynn News/KL Magazine)
		King's Lynn & West Norfolk Bicycle User Group
		King's Lynn Climate Concern
		Extinction Rebellion
		Active Norfolk
		West Norfolk Strategy Group
		Bus and Train companies
		Active Travel England
	<u>Monitor</u>	Keep Informed
Influence□	Norfolk Chamber of Commerce	Community Action Norfolk
fluenc	Family Action	Lady Bugs
<u>u</u> 	Youth Service	KL Parkrun
	RAC	Academy Trusts
	NHS	Universities & other HE/FE establishments
		Harry Seaton – TDB Youth Rep
		College of West Anglia
		Residents
		Project consultees
		St Margaret's & St Nicholas Ward Forum
		Alive West Norfolk
		Visit West Norfolk
		Discover King's Lynn BID
		West Norfolk Disability Information Service
		King's Lynn Town Guides
		King's Lynn Civic Society
		Mental Health Charities (MIND/Samaritans/8:56 Foundation)
		Sustrans
		Local businesses
	In	tterest>

APPENDIX 4 MONITORING AND EVALUATION PLAN

Fund OHY) Street Fund OHY) Fund OH	QUESTION Programme (please select): Name of Project. Fund capital amount: Cofunding public: Cofunding public: Total value of project: Total value of project.														
Four contains () Team Dead Project Color March Col	Programme (please select); Name of Project. Fund capital amount: Fund revenue amount: Co funding public: Co funding private: Total value of project: Copy this sheet to report on another project														
For any original mounts E Control Charles	Name of Project. Fund capital amount. Fund revenue amount: On hunding public: On hunding private: Total value of project. Today this sheet to report on another project.														
Foot captal amount E E E E E E E E E	Fund capital amount: Fund revenue amount: Co funding public: Co funding private: Total value of project: Topy this sheet to report on another project	ean Connectivity													
Conducting public E Cond	Fund revenue amount: Co funding public: Co funding private: Total value of project: Copy this sheet to report on another project	4232876													
Co Landing private. E Co Landing priva	Co handing public: Co handing private: Total value of project: Copy this sheet to report on another project														
Total value of project: Ex.26.60 Find value of project: Ex.26.60 Fin	Co funding private: Total value of project: Copy this sheet to report on another project	2022750													
Total value of project: E2:25.026 E-color with the color with	Total value of project: Copy this sheet to report on another project														
The company of the sheet to report on mother project The company of the sheet to report on mother project The company of the sheet to report of the company of the compan	Copy this sheet to report on another project														
Experience of the control of the control authority National authorit			Trievvention theme:		in to	Unit of measurement:	is this an indicator from Annex 1 of the M&E Guidance:	If previous answer is Yes' please confirm you agree to the indicator definition and evidence requirements as stated in Annex 1 of the M&E Guidance	Responsible for collecting (please select):	If previous II answer is providename of a providename of a	aal" tate nt is in	requency of eporting please select):	Please confirm you are confident in collecting data for this indicator.	Please confirm you are able to collect the baseline evidence as set out in Annex 1, if required (please	If answered 'No to any questions, please flag the issues here:
Could and the project delivery (private and public)* NA E Yes Agree Local authority C Select > Coal authority Every 6 months Yes poul (c) full-time equivalent (FTE) permanent jobs or regive and public)* NA Number of FTE Yes Agree Local authority C Select > Coal authority Every 6 months Yes a full-time equivalent (FTE) permanent jobs or regive and public)* NA Number of FTE Yes Agree Local authority C Select > Coal authority Every 6 months Yes a full-time equivalent (FTE) permanent jobs or regive and projects* NA Number of FTE Yes Agree Local authority C Select > Coal authority Yes a full-time equivalent (FTE) permanent jobs or regive and projects* Tansport 1.555km Km Yes Agree Local authority C Select > Coal authority Yes Total length of predictimal projects* Tansport 5.632km Km Yes Agree Local authority C Select > Annually Yes Total length of predictimal projects* Tansport 180 Number Yes Agree <td< td=""><td></td><td>560</td><td>NA</td><td></td><td></td><td>GI</td><td>Yes</td><td>Agree</td><td>Local authority</td><td></td><td></td><td>every 6 months</td><td>Yes</td><td>Yes</td><td></td></td<>		560	NA			GI	Yes	Agree	Local authority			every 6 months	Yes	Yes	
Foot authority Fo			N/A			ш	Yes	Agree	Local authority	V			Yes	Yes	
## of full-time equivalent (FTE) permanent jobs created improved through the project integrated for the voice and through the project integrated for through the project integrated capability the project integrated capability the project integrated for through the project integrated capability the project integrated capability through			NA			ш	Yes	Agree	Local authority	V		every 6 months	Yes	Yes	
Number of FTE Yes Agree Local authority Civil Annuality Yes Agree Local authority Civil Annuality Yes Yes Agree Local authority Civil Annuality Yes Annuality Yes Annuality Yes Annuality Yes Annuality			N/A			Number	Yes	Agree	Local authority	V		very 6 months	Yes	Yes	
Muncher of FTE Yes Agree Local authority C Select > Annuality Yes	# of full-time equ		N/A			Number of FTE obs	Yes	Agree	Local authority	V		every 6 months	Yes	Yes	
1555km Km Yes Agree Local arthority < Select > Annuality Yes	# of full-time eq-safeguarded the	anent jobs	N/A			Number of FTE obs	Yes	Agree	Local authority	٧		every 6 months	Yes	Yes	
Society Northern Yes Agree Local authority < Select > Annually Yes	Total length of r	of new cycle ways	Transport	1.555km		Km	Yes	Agree	Local authority	~		Annually	Yes	Yes	
6 Number Yes Agree Local authority < Select > Annually Yes	Total length of pe		Transport	5.632km		Km	Yes	Agree	Local authority	V		Annually	Yes	Yes	
SG Number Yes Agree Local authority < Select > Annually Yes	# of alternative		Transport	9		Number	Yes	Agree	Local authority	V		Annually	Yes	Yes	
TBC Tornes Yes Agree Local authority < Select > Annuality Yes	# of new or impro		Transport			Number	Yes	Agree	Local authority	V		Annually	Yes	Yes	
48 Number No Agree Local authority < Select > Annually Yes 2 Number Yes Agree Local authority < Select > Annually Yes TBC Tonnes Yes Agree Local authority < Select > Annually Yes	Change in air qu		Transport			Lonnes	Yes	Agree	Local authority	٧		Annually	Yes	Yes	
2 Number Yes Agree Local authority < Select > Annually Yes TBC Tonnes Yes Agree Local authority < Select > Annually Yes	Wider cycling infr		Transport	48		Number	No	Agree	Local authority	٧		Annually	Yes	Yes	
TBC Tonnes Yes Agree Local authority < Select > Annually Yes	Number of transp connection point	nsport nodes with new multimodal ints	Transport	2		Number	Yes	Agree	Local authority	V		Annually	Yes	Yes	
		bon dioxide equivalent reductions as a res	Transport	TBC		Tonnes	Yes	Agree	Local authority	٧		Annually	Yes	Yes	